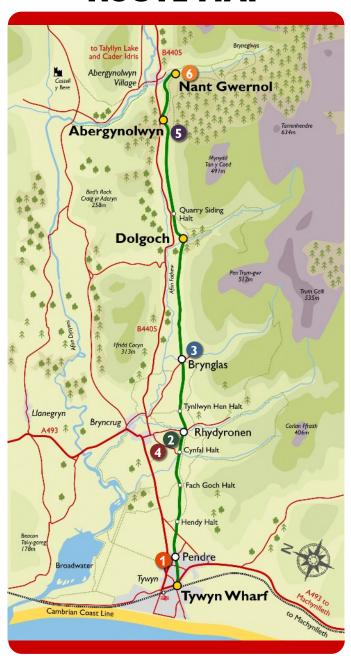
Rheilffordd Talyllyn Railway ROUTE MAP



THE WORLD'S FIRST PRESERVED RAILWAY

Tynllwyn Caravan & Camping Park



Luxury Static vans for hire
Touring vans and campers welcome

Good facilities on site • Only 2½ miles from Tywyn •
 Open March - October •

Small, family-run site nestling in the beautiful Welsh countryside, with the Talyllyn Railway winding past



Bryncrug, Tywyn LL36 9RD

01654 710370

info@tynllwyncaravanpark.co.uk www.tynllwyncaravanpark.co.uk





01654 710472


enquiries@talyllyn.co.uk | www.talyllyn.co.uk Gorsaf Wharf Station, Tywyn LL36 9EY

Photo Credits: ©Barbara Fuller ©Pam Whitehead



WALKS

4: Rhydyronen Loop - Hendy - Pendre



One of a series of six selected walks which start and finish at stations on the Talyllyn Railway

Rhydyronen Loop -Hendy - Pendre

From the station at Rhydyronen there is a splendid walk up the steep-sided valley of Nant Braich-y-rhiw where, after crossing the stream, you turn sharp left to return to the station to start the second part of this route. If you have the stamina, and help with transport, you could continue in a south-easterly direction to cross into Happy Valley. However, to continue this walk you then accompany the railway for an easy walk back to Pendre, passing an area of Open Access Land (Tir Cymen) at Hendy. Here you can make a diversion to your walk and climb the hill to enjoy superb views over Cardigan Bay. At Pendre you can take the train to Tywyn: it is such a short ride you may wish to walk through the town. The total distance is about 4 miles. Allow about 3 hours.

1 Take the Talyllyn Railway to Rhydyronen Station. From the station walk to the road, turn right and cross over the railway bridge. Go through a gate and walk ahead along a way marked lane, which soon forks. Walk to the LEFT, go through the gate ahead and walk up to Braich-y-rhiw. Go through the right-hand gate and walk by the farmhouse, going through two more gates and leaving by a very handsome, but ruinous, barn. Now continue ahead along a track, keeping a fence to your left. Go through a gate, and continue ahead. Go through another gate, and carry on, with trees to your left, and old mine workings up to the right. Pass through a gate and then climb a stile beside an old ffridd, or livestock pen. Now veer LEFT diagonally down towards the stream. Cross the narrow bridge and continue ahead, climbing the bank to reach a road.

2 Turn sharp LEFT and walk back down the lane, going through a gate and enjoying the expansive views ahead. After passing a small terrace of cottages on your right, do not turn right to return to the station but continue AHEAD, crossing a tall ladder stile and walking with the railway line on your right. Cross a stile beside a gate and continue ahead.

3 Go through a gate, cross a lane and go through another gate and continue ahead. Pass through three more gates beside the railway, then look out for another way marked gateway, ahead but a short distance away from the railway line. Go through and continue ahead to reach yet another

gate. Here you will find a little

sign which indicates that much of the hillside to your left has been designated as Tir Cymen, or common land, where you are free to enjoy yourself on foot. You can follow a courtesy path to reach this land, and then climb almost to the top of Graig Fach-goch to enjoy splendid views which, on a clear day, will encompass the coast stretching out to the tip of the Lleyn Peninsula and Bardsey Island. To continue, go through the gate, veer to the right and go through another gate.

4 Cross the bridge over the railway. Now ignore a metal field gate to your right but walk ahead for a few strides, and then go through the wooden gate to the RIGHT to walk through the farmyard at Hendy, veering right and passing through another four gates before you leave the farm and walk along a tarmac driveway to reach the road. Turn LEFT. Walk along the lane, cross over the railway and continue until you reach Ty-mawr on the left. Now turn RIGHT beside a sturdy, but disused, stone stile and walk along a single track tarmac lane which widens as it reaches houses at the edge of Tywyn. Continue ahead to cross a level crossing at Pendre Station to rejoin the Talyllyn Railway.

Tir Cymen

Hendy

Ty-mawr

Pendre Station

This is a whole farm management scheme designed to benefit wildlife, landscape, public access and archaeology as well as a healthy farming economy. Agreements cover whole farms and last for ten years. It is a basic condition of the Tir Cymen scheme that all Public Rights of Way are maintained in an unobstructed condition and are available for walking, riding and quiet enjoyment by the public, free of charge.


Cynfal

Fach-goch

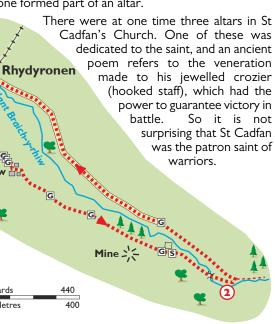
Graig Fach-goch Farm 🕢

St Cadfan's Stone

St Cadfan's Church is just a short walk from Pendre Station. Inside the church you will find an inscribed stone which dates from the 7th century, and which is considered to be one of the oldest such monuments to have a Welsh inscription. It has been moved from its original site, where it marked the grave of St Cadfan, and was at one time used as gatepost. Other ancient stones in the churchyard were removed with the St Cadfan Stone, but were later replaced. although not in their original positions.



Over the years there has been a debate regarding the meaning of the inscription. A translation which identifies it with the Lord's Prayer has been found in the church records. It is also thought that the holes in the stone were not the result of its use as a gatepost, but were in fact sockets for pegs which held a crucifix when the stone formed part of an altar.



This route was found to be open when it was checked. Things do change, however, so be prepared for this, and allow plenty of time.

Always follow The Country Code. Remember, this is sheep country: if you take your dog ALWAYS KEEP IT ON A LEAD!

Braich-y-rhiw

Bryn-y-castell 🔷



©Talyllyn Railway 2019 This route was devised, researched and written by Kittiwake Books, who also supplied the map.

Tir Cymen!

Open access

land